

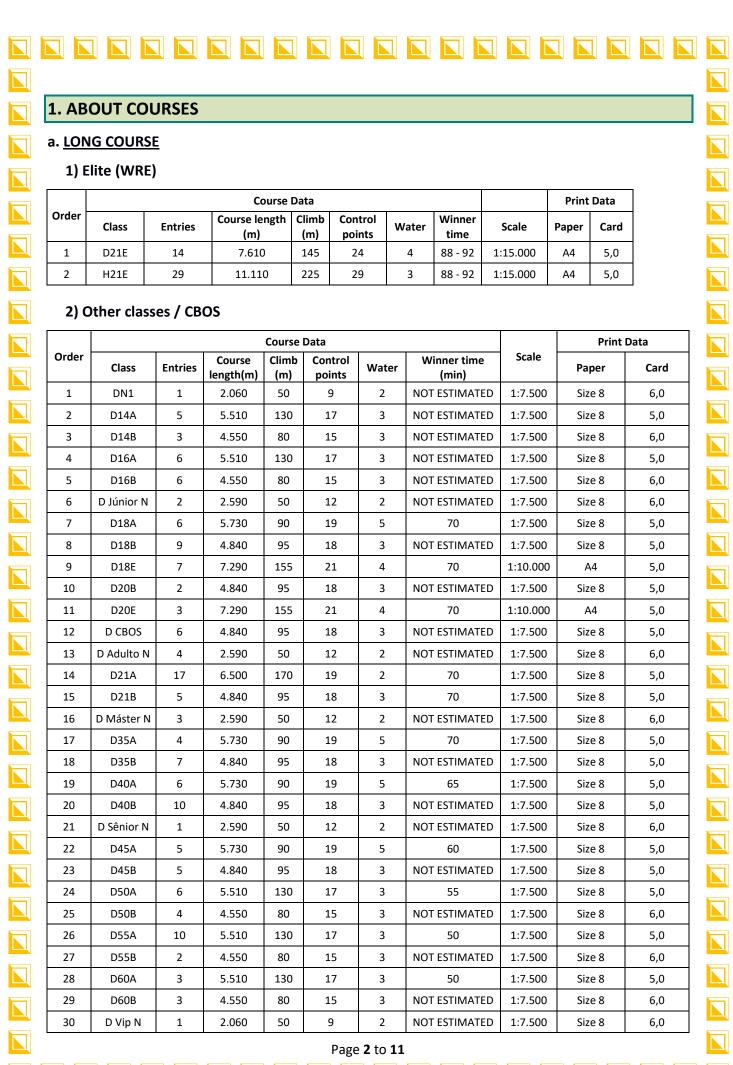
TECHNICAL BULLETIN Attached to the Bulletin 3

26° BRAZILIAN ORIENTEERING

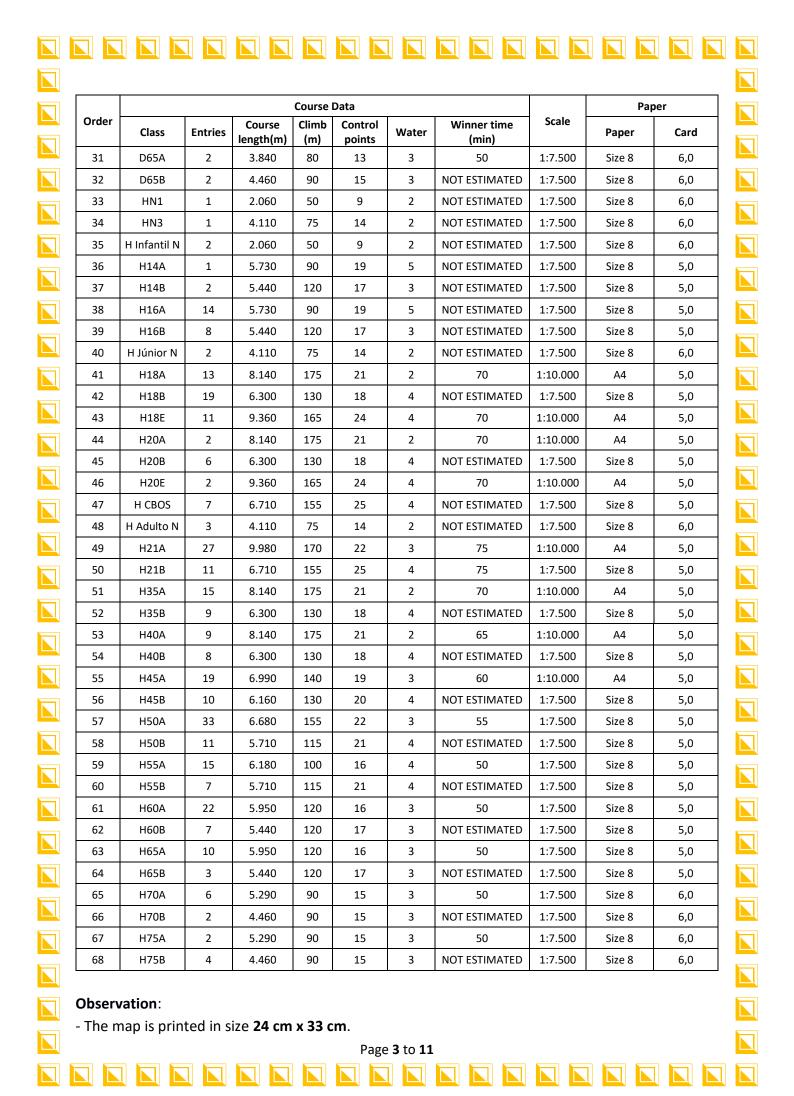
CHAMPIONSHIP - Cambor 2025

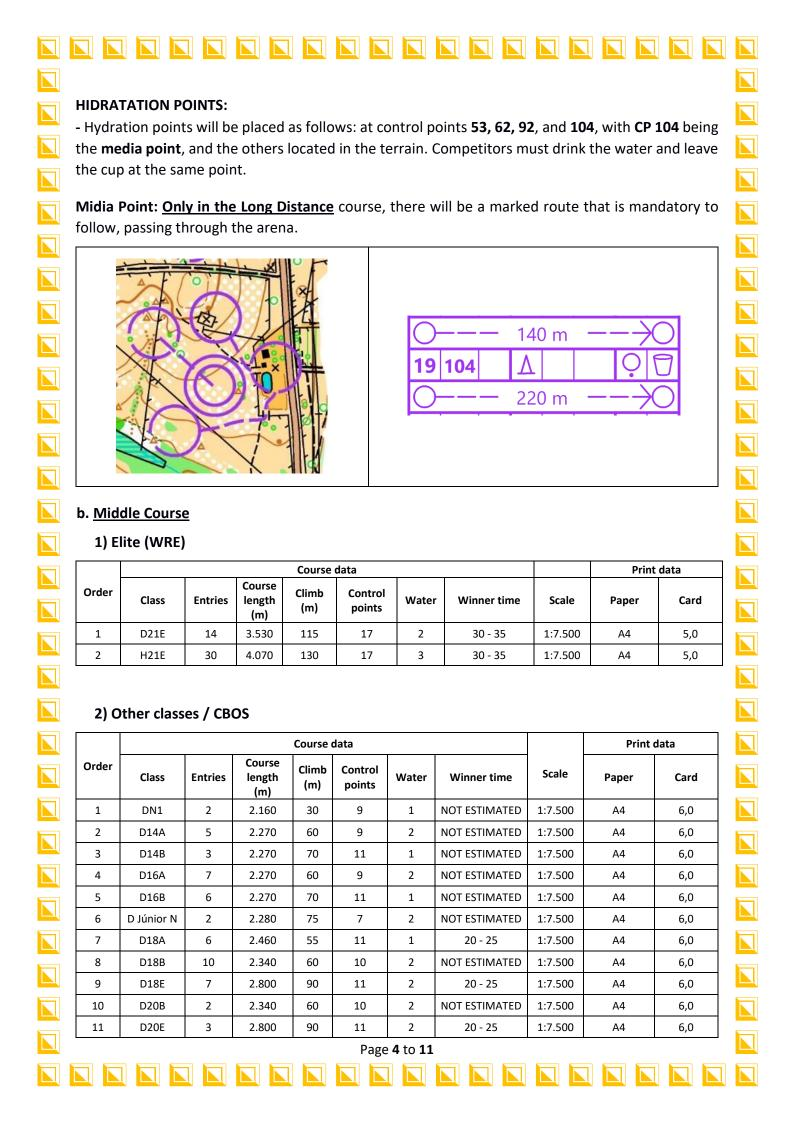


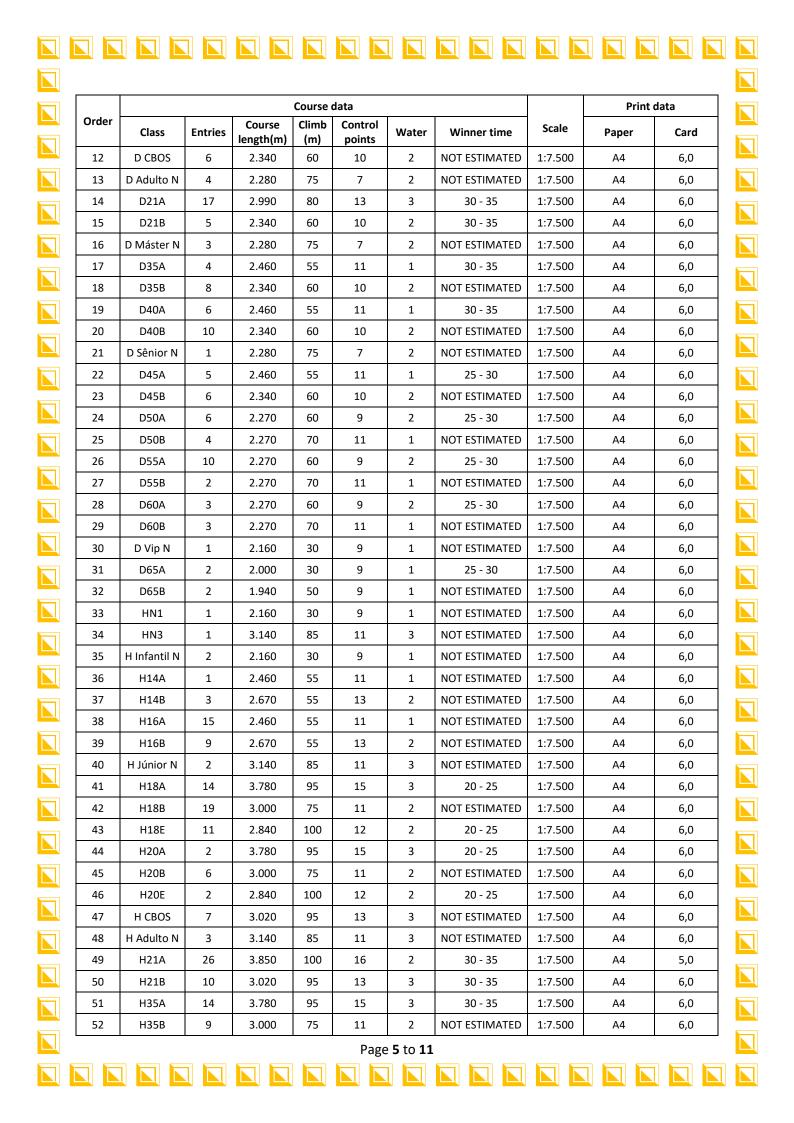


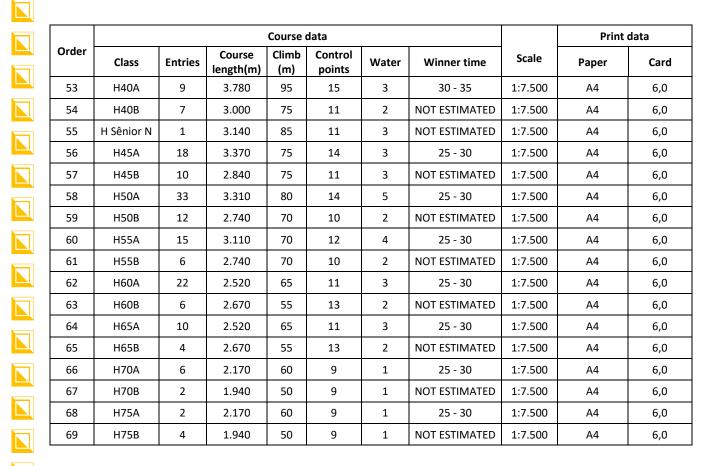












HIDRATATION POINTS:

- The hydration points will be installed as follows: at control points **41**, **46**, **52**, **57**, **60**, **67**, **and 62**. Competitors must drink the water and leave the cup at the same location.

c. Sprint Course

1) Elite

Order	Course Data								Print Data	
	Class	Entries	Course length (m)	Climb (m)	Control points	Water	Winner time	Scale	Paper	Card
1	D21E	13	2.540	32	13	-	12 - 15	1:4.000	Size 8	6,0
2	H21E	24	4.040	50	17	-	12 - 15	1:4.000	Size 8	5,0

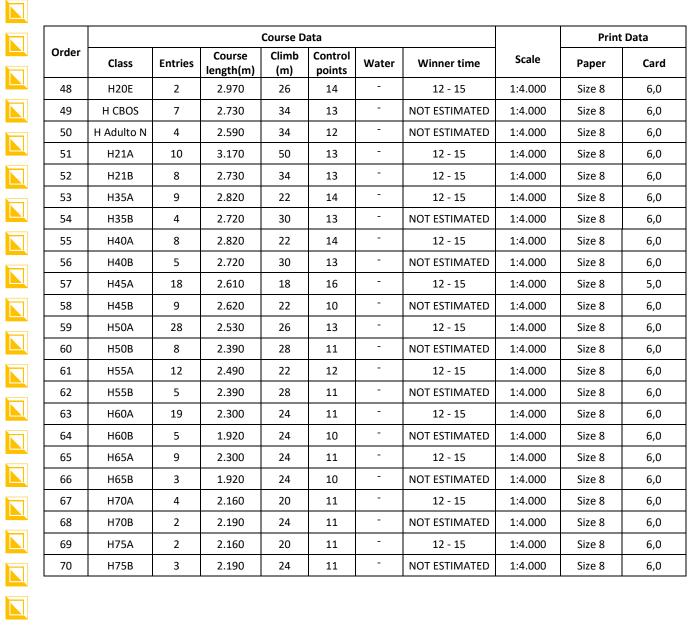
2) Other classes / CBOS

Order	Course Data								Print Data	
	Class	Entries	Course length (m)	Climb (m)	Control points	Water	Winner time	Scale	Paper	Card
1	DN1	2	1.500	18	9	-	NOT ESTIMATED	1:4.000	Size 8	6,0
2	DN2	1	1.500	18	9	-	NOT ESTIMATED	1:4.000	Size 8	6,0
3	DN3	1	1.850	18	12	-	NOT ESTIMATED	1:4.000	Size 8	6,0
4	D12B	1	2.190	24	11	-	NOT ESTIMATED	1:4.000	Size 8	6,0
5	D14A	5	2.170	20	11	-	NOT ESTIMATED	1:4.000	Size 8	6,0
6	D14B	3	2.180	28	10	-	NOT ESTIMATED	1:4.000	Size 8	6,0

Page **6** to **11**







Important:

- The map is printed in size 24 cm x 33 cm.

2. Maps and Pictures







Pictures in forest

3. The competition field (Forest)

- a. **VEGETATION**: The competition area includes extensive open land and semi-open areas (symbols 401 to 404), with patches of low vegetation and thorns (407 and 409). The terrain features native "Cerrado" vegetation, consisting of small trees and bushes (406 and 408), as well as forested areas near water bodies (405, 406, 408, and 410).
- b. **RELIEF**: The terrain includes hills, ditches, and both large and small **reentrants** (talwegs). Elevation varies up to **150 meters**.

In some areas, the ground is covered with gravel, so it is recommended to wear appropriate shoes.

c. HYDROGRAFHY: There are some temporary watercourses connected to small lakes.

d. ANOTHER DETAILS:

- The area is bordered by fences, paths, and farm roads with low traffic. It is important to be careful when crossing or following these roads.
- In the forest courses areas, some improvised electrical networks were not located because they are temporary linear objects, which may not exist at the time of the competition.





